The Search for Amelia Earhart: Expeditions to Nikumaroro



Archeological Society of Maryland Montgomery County, MD , October 2019 Lew Toulmin, PhD, FRGS



Llewellyn "Lew" Toulmin, Ph.D.

- Former Chair, Section on Emergency Management,
 American Society for Public Administration
- Consultant to 20+ US Federal agencies and 30+ foreign countries
- Fellow of the Royal Geographical Society & of the Explorers Club
- Expeditions in search of missing aircraft, persons, battlefields, plantations and towns
- Ph.D. in public administration & economics
- Traveled to 145 of the 196 countries on Earth
- Co-founder, Missing Aircraft Search Team

Today we will cover these topics:

- ✓ The exciting life of Amelia Earhart (AE)
- ✓ The disappearance and search
- ✓ Theories re the disappearance
- ✓ Expeditions to Nikumaroro
- ✓ Evidence for Niku
- ✓ Conclusions



Flag of the Republic of Kiribati



Nikumaroro island, Rep. of Kiribati

The Exciting Life of Amelia Earhart




Tomboy "Milly" born 1897, Atchison, KS...









...schooled in Chicago & Philly







"All the News That's fit to Print."

The New York Times.

THE WEATHER

AMELIA EARHART FLIES ATLANTIC, FIRST WOMAN TO DO IT; TELLS HER OWN STORY OF PERILOUS 21-HOUR TRIP TO WALES; RADIO QUIT AND THEY FLEW BLIND OVER INVISIBLE OCEA

INTER WITHOUT SET OF Purchase and a Purchase Street Service Street Service Street Service Serv

Miss Earhart Says Motors Spat and Gar Ran Low, But She Had Neither Fear Ner Deuth of Success.

> Gordon-She Flew Because It Would Have Been 'Too Institute' to Refuse.' The AMELIA CARRANE.

Council 25 in the liquid forms desired, some source account forms in the liquid count of the liquid country of the form the liquid country of the form the liquid country of the

FEDERATION AFRONAUTIQUE INTERNATIONALE

NATIONAL AFRONAUTIC ASSOCIATION OF U.S. A. IRC.

Certificate No. 12. T. Ce

1919: Nurse's aide

• 1920: first air ride

1921: pilot's license

• 1924: teacher of Syrian immigrant kids

• 1927: Lindbergh trans-Atlantic; woman?

 1928: AE trans-Atlantic in 3-person crew, 1st woman, lectures, book

• 1931: marries George Putnam

1932+: new records, lectures



She was the first to fly a gyrocopter across the US,

and set other records





s Worst dreds of ppled: ing.

ern New Eng d under and 8 to 19 Inches. cked by anow nunications and es were disruptdelayed by the of the year, northern portates last night. vy damage and The utilities mmunications as day and tonight. Cut Off.

d Vermont sufwinter's belated of these States from the rest of at hours as the weighted down

ade his living The handwriting compared haps, a turn

Amelia Earhart in Autogyro Makes Climb of 19,000 Feet

Does 18,500 Feet on First Test; Finds on Second Trial Machine Will Go No Further; Blown 20 Miles from Field.

WILLOW GROVE, Pa., April 8 -1 (AP) Amelia Earhart today added an- presence of her other outstanding performance to her Palmer Putnam, of brillians flying record by taking an crowd of about 100

Beech-Nut Gun

ry at crudbuzz rom 💢 Waldo G. Clegg Family Collection 201

Pitcairn Field, north She said she enjoys the blue and hoped to another try later for

tode Miss Earhart went flight shortly after two hours' rest.

[Continued on Second Page.]



with

tions as pris

the Connect

tabilsh a far

lage land in

ried through

cal member

Links Assoc

of the Con

Company o

ford men

lake comm

had alread

Roard dro

that the c in prison

Mr. John

Conn Весацие о personal con

said more than





First woman to fly solo trans-Atlantic, 1932















Amelia Earhart was awarded the Distinguished Flying Cross for her solo flight across the Atlantic Ocean in 1932.



old Medal was presented to Amelia Earhart by President Hoover in Washington on June 21, 1932.

Then – a new plane for the ultimate project



WORLD * FLIGHT

The Disappearance and Search

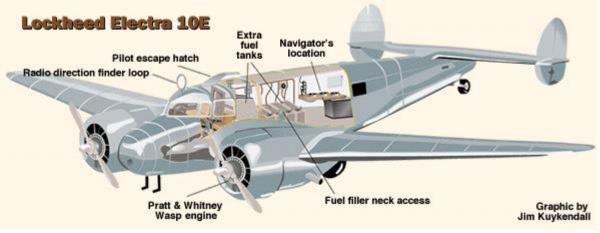



The Furdue Exponent Published Dally by Students of Purdue University VOLUME XLVIII. LAPAYETTE, INDIANA, THUERDAY, MARCH 18, 1897 NO.

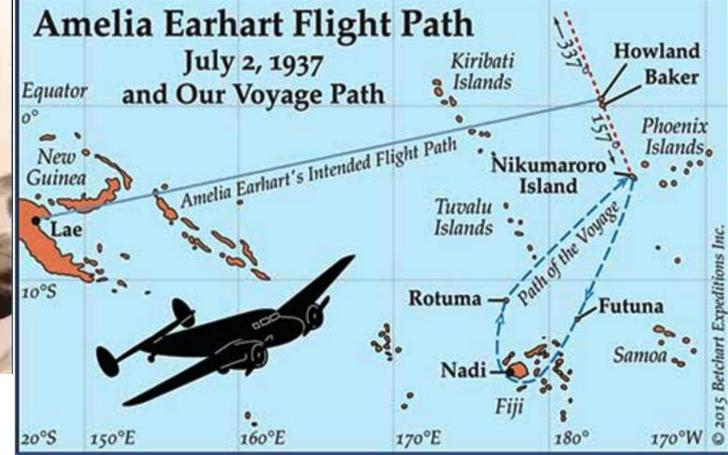
EARHART STARTS ON WORLD FLIGHT













JULY 2, 1937

-- 0646: "About 100 miles out..."

-- 0741: "We are on you but cannot see you...flying at 1000 feet..."

-- 0804: "We cannot hear you..." (AE unable to get RDF directions)

-- 0843: "We are on the line 157-337... flying north and south"



Tiny Howland is in this photo, taken at 1000 ft.

Apparent crash of the Electra by 1040...



...USCG cutter Itasca begins search



MISS EARHART FORCED DOWN AT SEA, HOWLAND ISLE FEARS; COAST GUARD BEGINS SEARCH

UNIVERSAL



FUEL HAD RUN LOW

Fliers Were Near Goal When Last Reported but Saw No Land

PLANE EQUIPPED TO FLOAT.

Has Sealed Gasoline Tanks and a Rubber Lifeboat for Emergency at Sea

NEWSREEL

SEA IN MAIN FOR

'All the News That's Fit to Print."

The New York Times.

VOL. LNXXVI.....No. 29,020

Record to Street Class Station.

NEW YORK, THURSDAY, JULY 8, 1907.

TWO CENTS IS NOT THE | THESE CENTS | FIRST CENTS Showing from

DRIME IN LANDROUGE DIVIGION WASNED INDICATES One Dead Many Felled in 91º Heat. TWO DEAD AS CHOR

THE WEATHER

changing fall and marrier to day; fall and september between account more probability of local STANSAGE IN MUNICIPAL

THE

RACE SPECIAL

VOL. CXXXL-NO. 32.

Entert at most-ton water of Science Patrillia.

SATURDAY EVENING, JULY 3, 1937

The Largest Daily Circulation in the Entire South

PRICE 2 CENTS

LOST IN PACIFIC OCEAN

Believed Adrift In Shark-Infested Waters

SEE RECORDGIRL'S DEATH Amelia Earhart And Navigator With Her On Missing Plane OVERSHOT

CROWD AT SUITNAMES

Califord Dick Entered in Oall Action Seeks \$70,000 Inaugural Furning of the FrancKy, Schoral; Charges Brandywine Hondloop He Cassed Fatal Hotel Fall

55 6457

DELAWARE PARK, Del.

(2-0) (2-0-0-1) g Secretary (2-0) - Acceler instance

Men Turser, Sr., has an death of a normal was charge. samped a secure program for oil today to Beig. Gen. Heavy the record Saturday's sport II. Declosedt in a slott rult. With good weather filed against hire asking \$70, promised, the crowd may er- oon damages in the fatal incood last Saturday's opening- jury a year ago of preffy Paday throng of 24,000.

Gay through of 20,000.

Through studies experience and
the the the description of the angle of the control of the angle of the control of the

their Section of the Contract which will be a look broader the thin and left to Disco weath on a whole was the main to a state of the finance of the look was a state of the finance of the look was pay enegreed at his time bridge

MEAY 6003 OHER

RAN OUT OF FUEL. THEORY: RADIO BELIEVED HEARD

WASHINGTON, July 3-(A. P.).-Count Guard headquarters received a report from Hawaii today that at 5.57 A. M., Eastern standard time, radio operators listening for possible signals from Amelia Earbart heard a series of long dashes on 3105 kilosycles. No identifying call was given.

HONOLULU, July 3-(A. P.). - Distreas signals signed with the call letters of Amelia Enrhart's monoplane flashed over the Pacific today in the midst of a feverish sea and sky hunt for the famed aviatrix, missing in equatorial waters surrounding tiny Howland Island.

Miss Earlast was on a perilous 2,550-mile fitte from New Guinea for Hewland Island.

A Navy flying boot left Pearl Harber to join the Coul-Grand cetter Bisses and the mine-aveoper Swan in stability . for the missing fliers,

WARSHIP'S PLANES START SEARCH FOR MISS EARHART: NO DEFINITE SIGNAL HEARD

\$160,000,000 Mortgage

President's Friends Say He words place trangen but sensored Most Be Supported, That 'New Party' Looms

GUFFEY ATTACKS HUGHES

Declares He Leads Fors-Pennsylvanian Yalids Floor After Sharp Questioning

By TERMER CASSAGOR

Conceled for 50 Cents COLORADO IN ACTION

Director of Hunt Says Fliers' Fate Should Be Known Monday

104,000 SQ: MILES COVERED

Itasca, Swan Have Scanned Area North of Howland-Lexington Speeds West

PUTNAM STILL HOPEFUL

Husband of Lost Filer Belleves She May Be Found in Area Below Howland Islands

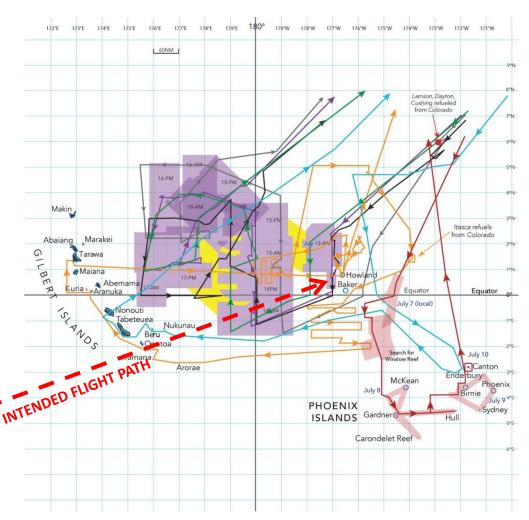
ABOARD U. S. S. OCCURADO by T.—Three places categories on the battlestop Colorado for Annie Earliet's round-the after two hours to report so trace eighted of the mining five and her savigator, Frederick J. 3000

hand helded, they arell that was the goal of the Earlant place after it sole off from Las, New Colon. coloquiled the places at 3 DD F. M., and-Paulin time (12.00 F. M., Eastern daylight time), The places returned at 4.30 F. M. (12.50 A. M. Phillippe, Statute daylight


Myeterious Stavals Continue

Float planes from USS Colorado

search to the south








Theories re the Disappearance




Lots of theories!











Crashed at Sea?

1989: mapping search by Longs N+W of Howland

1994: Timmer/Williamson attempt

1999: search by Timmer 45 days w/ side scan NW of Howland

2002: Kammerer attempt; Elgin Long 27 day search

2006: Nauticos/Waitt search 687 sq. mi. NW of Howland


2009: Nauticos/Waitt search 2000 sq. mi W of Howland

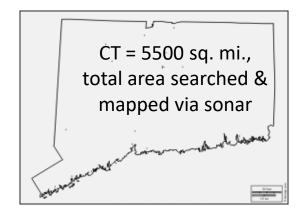
2017: Nauticos/Eustace search 960 sq. mi. N/S of Howland





Mermaid Vigilance + AUV used by Nauticos in early 2017





Alternate theories



SAN MATEAN SAYS JAPANESE EXECUTED AMELIA EARHART

San Mateo Cimes

A Top Justice Department Official **Exposes The Long-Buried Scandal**

> AMELIA EARHART climbs out of her small plane ◀ JAMES GOLDEN, a Justice Department official, accuses FDR

of covering up Amelia Earhart's "mysterious" death in 1937.

FDR's Amelia Earhart 'Watergate' By LEON FREILICH

Betrayed by FDR?

WOMAN'S STORY: **Aviatrix Died Before Saipan** Firing Squad


viatrix was executed by a Japanese firing squad every hile the U. S. Navy was spending \$4,000,000 in a futil



Marshall Islands?







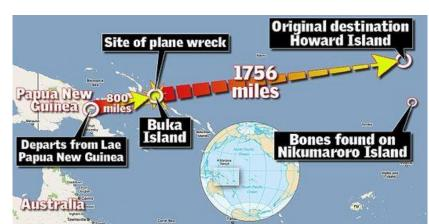
"Flight to Freedom" 1943 movie



Objects found by Parker Hannifin Corp on Endrikin island Mili Atoll, RMI in 2015

MARSHALL ISLANDS 44 c EARHART FLIGHT ANNIVERSARY 1937-87 IN MILL OPPONE? ORASHLANDING AT MILLI ATQLE JULY 2, 1937 10:11 // 1:23:59

New Guinea?



Re-appeared in NJ?

THE EVENING NEWS Newark, N.J., Tuesday, November 10, 1970

Claim N.J. Woman Is Amelia Earhart

published a book yesterday Mrs. Bolam's. claiming Amelia Earhart was captured 33 years ago by the

YORK (UPI)- Two yesterday, had "no comment" to Air Force officers the report she was a friend of

The book was published by Japanese on a spy mission McGraw-Hill. Klass is an acsurvived eight years of captivi- count executive with ABC radio ty and may be living today in San Francisco and Gervais is Irene liaison officer for the Clark

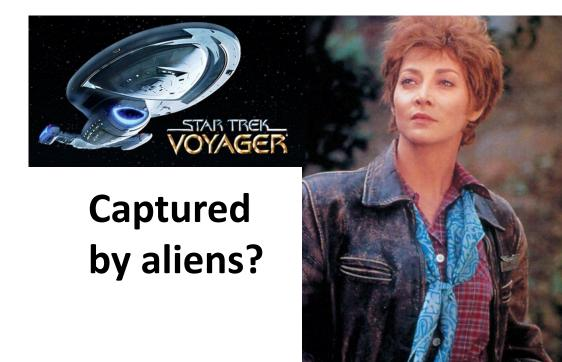




Tokyo Rose(s)?







History Channel claims this pic shows AE+FN + plane! See them? **HISTORY** AMELIA EARHART

PL-MARSHALL ISLANDS, JALUIT ATOLL, JALUIT ISLAND. ONI #14381
JALUIT HARBOR.

Me neither!

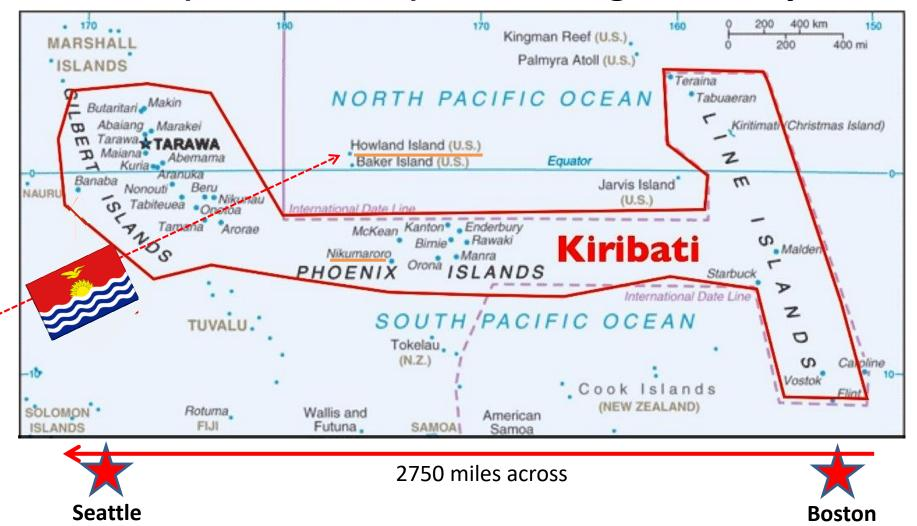
Japanese blogger found this pic in 30 minutes on-line – from 5 Oct 1935 – 2 yrs before the crash!



Expeditions to Nikumaroro



Kiribati ("keer e bas") is both huge and tiny



Land area size: 313 sq. mi.; only 5 x area of DC

Total area size: 1.35 million sq. mi.; 5 x area of Texas!

Population: only 115,000

TIGHAR Niku Expeditions to Date:



- 1989 Land Search
- 1991 Land and Underwater Search
- 1996 Land Search on Niku
- 1997 Land and Underwater Search
- 1998 Research: In England and on Kanton Is.
- 1999 Land Search
- 2001 Land (7-Site)/Underwater Search
- 2003 Underwater Search
- 2007 Village and 7-Site Search
- 2010 7-Site and Underwater Search
- 2012 --- 2015 --- 2017 --- 2019 (NGS)

Our 2017 Expedition:










The International Group for Historic Aircraft Recovery

Betchart Expeditions INC.









Our effort attracted media attention

The New York Times

Amelia Earhart's Disappearance Still Captivates Searchers, 80 Years Later



Bone-sniffing dogs will search for Amelia Earhart's remains on remote island





Exclusive: Bone-Sniffing Dogs to Hunt for Amelia Earhart's Remains

In what may be the best chance yet to learn the famous aviator's fate, forensic dogs are headed to a Pacific island to search for her bones.

(14 / 16)




Ten-year-old Marcy and her handler, Miranda Townzen, help law enforcement agencies investigate crime scenes and cold cases.

PHOTOGRAPH COURTESY LYNNE ANGELOR

Sniffer dogs on mission to find bones of Amelia Earhart



A good ship and a great crew















First sight of Niku













Getting ashore and around











A beautiful island

















In 7 days on the island I was lucky to work

most of the major sites



Humans worked hard...

















...and were great companions...























...but the dogs were the stars!




























HHRD dogs + Niku =













Dogs confirmed human residue at the Ren Tree, as forecast by TIGHAR



Soil, coral and tree material collected for DNA analysis -- human DNA found!

Neanderthal & Human DNA

from Dirt (not just bones or teeth)



April 2017

Neandertal and Denisovan DNA from Pleistocene sediments

Viviane Slon^{1,*}, Charlotte Hopfe¹, Clemens L. Weiß², Fabrizio Mafessoni¹, Marco de la Rasilla³, Carles Lalueza-Fox⁴, Antonio Rosas⁵, Marie Soressi^{6,7}, Monika V. Knul⁸, Rebecca Miller⁹, John R. Stewart⁸, Anatoly P. Derevianko^{10,11}, Zenobia Jacobs^{12,13}, Bo Li¹², Richard G. Roberts^{12,13}, Michael V. Shunkov^{10,14}, Henry de Lumley^{15,16}, Christian Perrenoud^{15,17}, Ivan Gušić¹⁸, Željko Kućan¹⁸, Pavao Rudan¹⁸, Ayinuer Aximu-Petri¹, Elena Essel¹, Sarah Nagel¹, Birgit Nickel¹, Anna Schmidt¹, Kay Prüfer¹, Janet

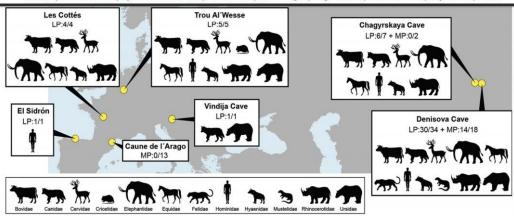


Fig. 1. Ancient taxa detected in Late Pleistocene (LP) and Middle Pleistocene (MP) sediment samples from seven sites. For each time period, the fraction of samples containing DNA fragments which could be assigned to a mammalian family and authenticated to be of ancient origin is indicated. The shaded symbols representing each family are not to scale.





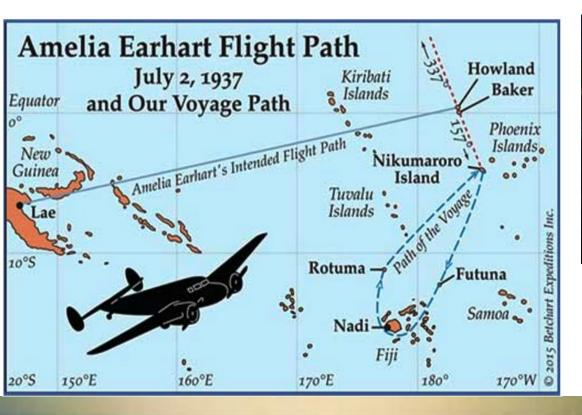
- 85 teaspoon-sized samples of dirt from 7 Euro-caves
- 4 w/ Neanderthal DNA; 1 w/ Denisovan DNA
- Modern DNA "hook" used to find ancient DNA
- Future std. technique?

Evidence for Nikumaroro



The TIGHAR theory: complicated, but feasible





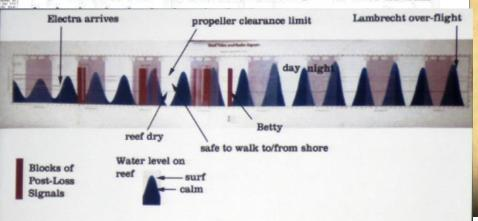








FAINT SIGNALS HEARD FROM AMELIA'S PLANE



Signal

Weak signs, "erratic, undeciph."

"Something like generator start"

Unreadable, "Earhart" mentioned

Earhart voice, SOS loud & clear

Unintel. voice, "like last night"

Weak signals, "L-A-T"...

"Hear her now, weak..."

(Itasca requests dashes)

Weak, unreadable

Carrier wave

July:

3

GM Time

0200

0400

0517

0530

0600

0600

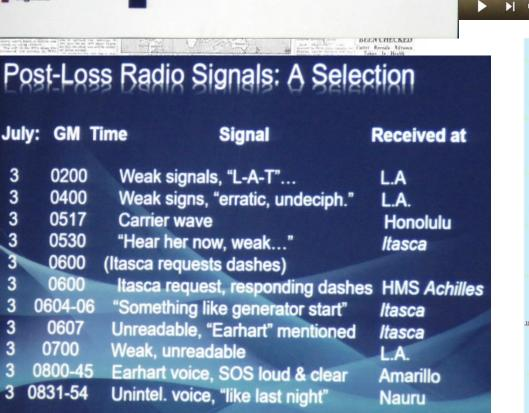
0604-06

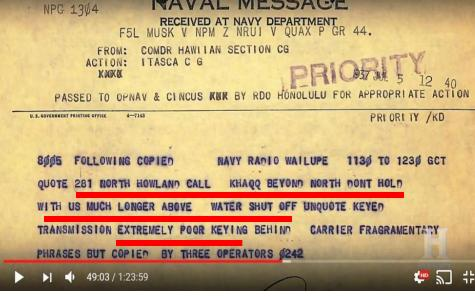
0607

0700

0800-45

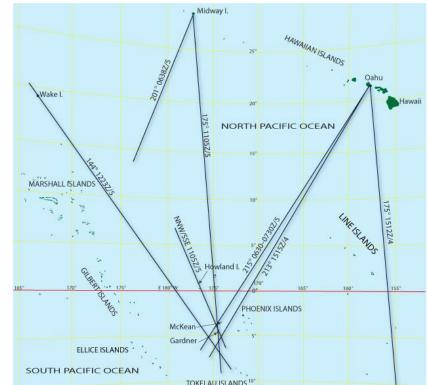
0831-54





Amelia Earhart: The Lost Evidence

ACTION CO



13 bones found in 1940...



_	1 Grbdal width 38.5mm
-	2. Orbital height 33.5 mm
	771 741 751 751 751 751 751
	Orbital index - ON X 100 - 3350 - 87.0
	dhis indicates a European -
-	(Polynesians are about 89.0)
	Exull
	3 Kength 182 mm
	4. Breadth 137 mm
-	cephalic index B x 100 = 13700 = 753
-	/ 182
-	Ins indicates also a European.
	Karl Pearson's formula for Stature
\sim	ya anana
(3)	S = 70641 + 2894 × H Numerus is 324 : height is 163,406 cm
- 30	Numerus is 33.4 : height is 163.406 cm 5 ft 43 in.
	2,4.72.64
6	3 * 78.664 + 2.376 T
_	Jibia = 37.2 : height is 167.051 cm
	* 5 ft 5.7 m
(7)	S = 89.925 + 3.271 R
Ú	Radius = 24.5 : height is 170064
	* 5 ft 6.5 in.
	Average of these three measurements
	is 5 ft. 5.5 inches.
-	
\rightarrow	I di miles
	Sw Morsher gor
	asi got
	4 7

"Body had obviously been lying under a 'ren' tree and remains of fire, turtle and dead birds appear to indicate life. All small bones have been removed by giant coconut crabs which have also damaged larger ones."

1940 official British report



...consistent (?) with AE

Evidence at the "Seven Site" on Niku

1. Freckle crème jar, US; AE used such crème

2. 1930s era women's compact

3. Pocket knife, US, broken apart

4. Human bone found by TIGHAR

5. Human bones found in 1940

6. 1400 fish bones & uneaten fish heads

7. Melted glass bottles and 11 fire features

8. Clam shells for catching water

9. US-made zipper

10. Glass shards used as knives

11. Forensic dog alerts

12. Human DNA from Ren tree area










A pharmacy vial found on Niku in 2017, from near AE's home?









Perhaps bits of the plane were spotted at

Niku in a photo...










...and by an eyewitness:

Emily Sikuli

Aircraft skin found 1991






- Aircraft aluminum.
- Hand-stamped label and the font type indicate pre-1938 manufacture.
- Attached rivet is pre-1940 style and it is not a flush riveted head as used on WW II aircraft.
- Possible match to 1937 patch covering window

Plexiglas found on Niku in 1996



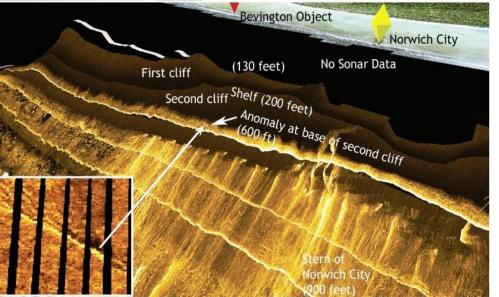
- Matches Lockheed Window Specs as in:
- Correct material, Polymethyl methacrylate
- Correct curvature
- Correct thickness, 1/8 inch
- It does not match any window on a World War II airplane



Limited searches done underwater thru 2017...











...with no success

The August 2019 Niku NGS Follow-up Expedition




Bob Ballard and Nautilus



MV Taka



Tom King, PhD



Fred Hiebert PhD, NGS



Lynn Angeloro & Berkeley



2019 NGS/TIGHAR, Tom King Expedition Efforts

1. The 2019 Effort included:

- A. Bob Ballard's crew aboard the research vessel Nautilus.
- B. Land archaeology team at the 7-Site.
- C. Team that visited Tarawa Island, search for lost bones.

2. The 2019 team visually examined underwater:

- a) 100 percent of the island down to 750 meters [2,400 feet].
- b) 100 percent of the primary zone visually down to 900 meters [3,000 ft].
- c) Metal objects collected, analysis pending.
- d) The island rises thru 5,000 meters [3 mi, 16,000 ft] of ocean; areas not searched?
- 3. Niku 2019 Island Archaeology: Dog alerted, additional soil collected, one bone found, analysis pending.
- **4. Tarawa Island Research:** Hiebert and team visited Tarawa, examined fragments of a human skull in the Cultural Centre.

WATCH THE NATIONAL GEOGRAPHIC TV SPECIAL, OCTOBER 20, 2019

VIEW IT AS A SCIENTIST





Images from the 2019 Expedition to Niku



Researchers use UV light to find human remains in the coral



Skull fragments possibly from Niku at the Cultural Centre and Museum in Tarawa




Fred Hiebert of NGS and Jamie Bach collecting possible DNA



Border Collie Berkeley on Niku



Divers in the primary search area, on the NW slope of Niku



Autonomous sonar vessel being launched from *Nautilus*

More Images from 2019



Searching the bottom of the "skull hole," where dogs alerted



Examining rubble from "skull hole"



Big Ren tree area being excavated



Excavating thru 1 trillion pieces of coral, each of which looks like bone



Berkeley detecting near the Big Ren tree

Conclusions



So, where are they?





My estimate:

- 30% chance they crashed at sea near Howland, probably S not N
- 9% chance Marshall islands
- >1% other conspiracy theories
- 60% landed & died on Niku





IMHO Niku proven to

"a preponderance of the evidence"—but not "beyond a reasonable doubt"



Last photo of AE/FN



THANKS!!!
QUESTIONS?

